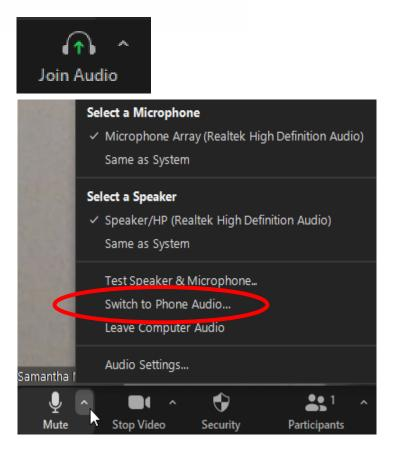
# Columbia Basin Collaborative Blocked Areas Work Group

August 23rd, 2023 1:00pm-2:30pm PT/2:00pm-3:30pm MT

#### **Zoom Webinar Features**

- If you have not connected your audio, click on the "Join Audio" at the bottom left of your screen.
- To **switch to phone**, click the arrow next to the microphone icon and select "Switch to Phone Audio".
- If you have joined by browser, please click "Audio Settings"



For technical support, please contact Colin Johnson

#### **Zoom Webinar Features – Work Group Members**

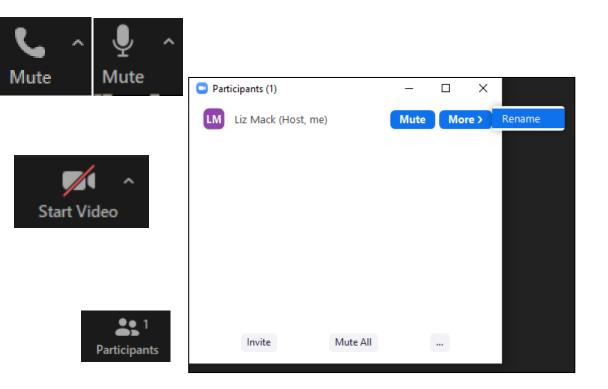
Keep yourself on mute when not speaking.

**Use video,** if possible, to promote face to face communication.

If needed **rename yourself** in the participant panel.

Find your **raise hand function** at the bottom of your screen

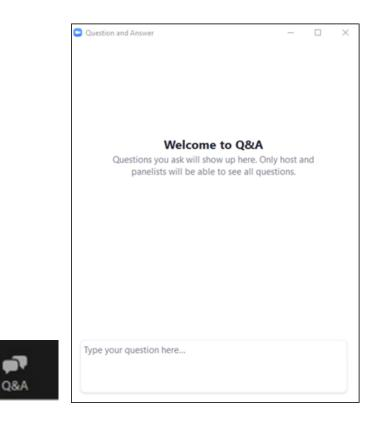




#### **Zoom Webinar Features – Audience Members**

Audience members will remain muted.

If you have technology issues, please use the Q&A feature to reach our team



### Welcome, Agenda Review, and Updates

# **Meeting Guidelines**

- Honor the agenda
- Listen to understand and ask questions to clarify
- Balance speaking time
- Don't pile on
- Be hard on the problems, soft on the people
- Seek alignment and common ground wherever possible
- Be present





Time (PT)	Торіс
1:00 – 1:10 pm	Welcome, Agenda Review, and Updates
1:10 – 1:35 pm	Upper Snake Funding Concept
1:35 – 1:50 pm	Blocked Area Survey
1:50 – 2:25 pm	Blocked Areas – Tributaries to the Willamette River
2:25 – 2:30 pm	Confirm Next Steps, Upcoming Meeting Topics, and Summary

## **Upper Snake Funding Concept**

### **Blocked Area Survey**

## **Blocked Areas – Tributaries to the Willamette River**

### **Blocked Areas – Work Plan**

N/A	April	May	Aug	Sep	Oct	Nov	Dec	Jan 2024	Feb	March	April
Blocke Area	d Trib. to the CR	Trib. to the CR	Trib. to the Willame- tte	Trib. to the Willame- tte	Trib. to the Snake	Trib. to the Snake	Upper Snake	Upper Snake	Upper Columbia	Upper Columbia	Basin- wide

- What are the blockages in this area (including non-hydro dams/ dams with less than 5MW)?
- Which entities and organizations are involved in managing this area?
- What policies govern this blockage/area?
- What are the social dynamics around this blockage?
- What actions could be taken to improve passage at this blockage (capturing associated costs and timing)?

## Thank you ~

